



EXPERIENCES RATES - 2019/2020







TYPOLOGIES

ADVENTURE

CULTURAL

CULINARY


FLIGHTS



EL SOLITARIO TRAIL AND SALTOS DEL PETROHUÉ RIVER

VICENTE PÉREZ ROSALES NATIONAL PARK

The El Solitario Trail traverses the southwestern face of the Osorno Volcano through a secondary forest of trees such as coigüe (Nothofagus dombeyi), which are endemic to southern Chile. The route is covered with ash from the Calbuco Volcano, and at one point along the trail, the forest crosses the dry bed of an old river that was one of the primary lava flows in the last eruption of the Osorno Volcano in 1834. When the trail ends, we will visit Saltos del Petrohué River, rapids formed after one of the volcano's eruptions.



ADVENTURE HIKING HALF DAY

TECHNICAL DETAILS

Duration: : 4 hrs **Distance by car:** 62 km **Distance on foot:** 6 km

Physical difficulty: Walk with moderate difficulty.

Optional: by bicycle, high difficulty level

EQUIPMENT INCLUDED

 $Hiking \, poles, raincoat, sunscreen, snack, and \, drinks. \\$

Optional: Bicycle + helmet + gloves

RECOMMENDED ATTIRE

Hiking shoes, pants, and shirt. Second and/or third layer depending on the season and weather conditions. Backpack, water bottle, hat for sun or cold, and sunglasses.

PASO DESOLACIÓN TRAIL

VICENTE PÉREZ ROSALES NATIONAL PARK

This hike begins in the northern sector of the park, at one of Chile's first mountain refuges (built in 1933) and the volcano's first ski center. It begins with a 40-minute ascent to the valley between the volcano and Cerro La Picada, where we will enjoy an incredible panoramic view of the basin and the volcanoes adjacent to Lake Todos los Santos. The trail descends to the lake and ends in the Petrohué sector. This hike provides views of the Osorno Volcano's peak and glaciers and is ideal for those who enjoy hiking and photography.



ADVENTURE HIKING FULL DAY

TECHNICAL DETAILS

Duration: 6-8 hrs **Distance by car:** 160 km **Distance on foot:** 13 km

Physical difficulty: Walk with high difficulty Option 1: Walk with snow shoes in winter,

low difficulty.

Option 2: Bicycle, only for experts

EQUIPMENT INCLUDED

Hiking poles, raincoat, sunscreen, box lunch, snack, and drinks.

Option 1: Snow shoes + poles
Option 2: Bicycle + helmet + gloves


RECOMMENDED ATTIRE

Hiking shoes, pants, and shirt. Second and/or third layer depending on the season and weather conditions. Backpack, water bottle, hat for sun or cold, and sunglasses.

CAYUTUÉ LAGON TRAIL

VICENTE PÉREZ ROSALES NATIONAL PARK

This excursion begins with a boat ride on Lake Todos Los Santos (1 hr). We will walk along a trail surrounded by Valdivian forest, heading south to the Cayutué Lagoon. We will stop for lunch with the Puntiagudo Volcano in the background. The first part of the trail is a section of the route used by the Jesuit missionaries. It then turns eastward and returns through the Vuriloche Pass, where there are vestiges of Monteverde, believed to be the oldest route in the Americas.



ADVENTURE HIKING FULL DAY

TECHNICAL DETAILS

Duration: 5-7 hrs

Distance by car: 147 km **Distance on foot:** 13 km

Physical difficulty: Hike with high difficulty

Option 1: on bike, experts only

Option 2: fishing

EQUIPMENT INCLUDED

Hiking poles, raincoat, sunscreen, box lunch, snack, and drinks.

Option 1: snow shoes + poles

Option 2: Rod + lures/flies + line and reel

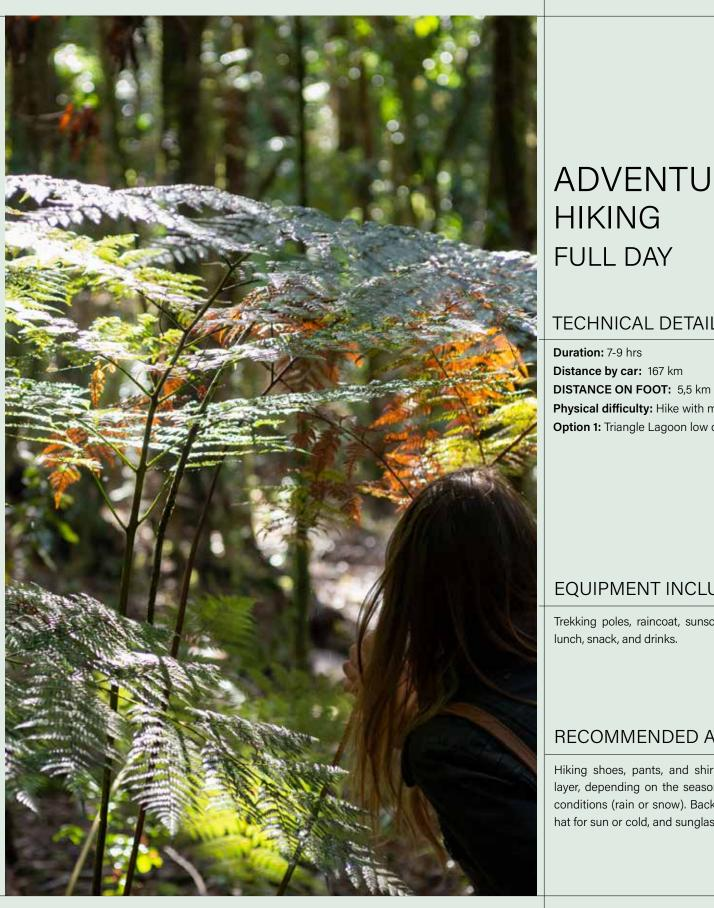
RECOMMENDED ATTIRE

Hiking shoes, pants, shirt, and second and/or third layer depending on the season and weather conditions (rain and/or snow). Backpack, water bottle, hat for sun or cold, and sunglasses.

ANCIENT ALERCE HIKE

ALERCE ANDINO NATIONAL PARK

Traveling along the first part of the Austral Highway, we reach the entrance to the Alerce Andino National Park, founded to protect the alerce (Patagonian cypress, Fitzroya cupressoides) forest. These noble trees were once on the brink of extinction due to the high quality of their wood, which was used for building homes and ships. The hike begins on an old logging trail with a gradual ascent to see 3,500-yearold alerce trees. After lunch we conclude the tour at the Chaiguenes Lagoon. The park has a rather unique ecosystem that serves as a habitat for species such as the world's smallest deer, the pudu, the guiña (Chilean cat), and the tiny marsupial called the monito del monte.



ADVENTURE HIKING **FULL DAY**

TECHNICAL DETAILS

Duration: 7-9 hrs Distance by car: 167 km

Physical difficulty: Hike with medium difficulty Option 1: Triangle Lagoon low difficulty

EQUIPMENT INCLUDED

Trekking poles, raincoat, sunscreen, box lunch or lunch, snack, and drinks.


RECOMMENDED ATTIRE

Hiking shoes, pants, and shirt. Second or third layer, depending on the season and the weather conditions (rain or snow). Backpack, water bottle, hat for sun or cold, and sunglasses.

RAFTING

PETROHUÉ RIVER

This activity begins at the base in Ensenada, where the guides will provide equipment and instructions for the river along with a safety talk. We head toward the Petrohué River, where the guides will divide the groups and give the final instructions before we get into the rafts and begin our 50-minute descent with class 3 rapids (5 is the most difficult). We end in the Cable sector, where we change our clothes and enjoy a snack.



ADVENTURE RAFTING HALF DAY

TECHNICAL DETAILS

Duration: 4-5 hrs **Distance by car:** 60 km **Km on the water:** 8 km

Option 1: River kayaking for experts

Option 2: Double duckie

Physical difficulty: High intensity physical

activit

EQUIPMENT INCLUDED

Wet suit and boots, helmet, oars, towel, sunscreen, snack, and drinks.

RECOMMENDED ATTIRE

Comfortable, warm cloths to put on after leaving the water.

KAYAKING EXCURSION

RELONCAVÍ ESTUARY

This excursion begins at the base in Ensenada, where the guides will provide equipment and instructions for the river along with a safety talk. We head toward Ralún, where we begin paddling from the mouth of the Petrohué River, heading toward Cochamó. This activity takes place in seawater, although in an area protected from large waves and tidal swells, accompanied by a mountain setting, making this an experience that is both safe and stunning. We stop at Señora Yolanda's for lunch and then continue by kayak to Cochamó, where the excursion concludes.



ADVENTURE KAYAK FULL DAY

TECHNICAL DETAILS

Duration: 8-9 hrs **Distance by car:** 110 km **Km in kayak:** 15 km

Physical difficulty: Medium intensity physical

activity

EQUIPMENT INCLUDED

Wet suit and boots, life jacket, towel, lunch, snack, and drinks.

RECOMMENDED ATTIRE

Comfortable, warm cloths to put on after leaving the water.

FLY FISHING

PETROHUÉ / MAULLÍN/ PUELO / RAHUE RIVERS

Fly fishing in different rivers in the area. The Petrohué River is closest to the hotel and is ideal for trout and salmon (Chinook in March and April) fishing. We ride the river in a cataraft or fishing boat for 2 plus the guide. River fishing consists of 2 half-day sessions with a break to enjoy a box lunch on the riverbank in a wonderful setting of mountains and forests—an ideal panorama, not only for fishing enthusiasts, but also for anyone who enjoys nature.



ADVENTURE FLY FISHING FULL DAY

TECHNICAL DETAILS

Duration: 7-8 hrs
Distance by car: 88 km
Time fishing: 5-6 hrs
Option 1: Maullín River
Option 2: Puelo River
Option 3: Rahue River

Physical difficulty: Low-intensity physical

activity.

EQUIPMENT INCLUDED

Fishing license, rod, reel, line, and flies. Country lunch, drinks, and snack.


RECOMMENDED ATTIRE

Optional, waders and wading shoes. Pants, shirt, jacket, and hat for fishing.

HORSEBACK RIDING

LAS TRANQUERAS

We begin with a 20-minute drive toward Puerto Varas to the stables at Condominio Las Tranqueras. We are greeted by Gustavo, who will give us safety instructions and provide us with the necessary safety equipment. We will ride through a forest with native flora and fauna, smells such as the tepa tree (Laureliopsis philippiana) and sounds such as woodpeckers knocking on trees in search of food. Another option is to ride through the forest in a horse-drawn cart, which is particularly appropriate for children and people with mobility problems.



ADVENTURE HORSEBACK RIDING HALF DAY

TECHNICAL DETAILS

Duration: 4 hrs

Distance by car: 42 km Time on horseback: 2 hrs Option 1: Horseback riding

Physical difficulty: Low intensity physical activity.

EQUIPMENT INCLUDED

Helmet, gaiters, rain poncho, drinks, and snack.


RECOMMENDED ATTIRE

Long pants, second or third layer depending on the weather conditions, and hat for sun/cold.

ROUTE OF THE COLONISTS

LAKE LLANQUIHUE

The excursion begins at the Osorno Volcano ski center, walking toward the scenic overlooks of the Llanquihue Volcano and Lake. We will continue toward Puerto Octay, passing through scenery surrounded by fields. After a visiting the city of Puerto Octay, we continue around the border of the lake and have lunch at a typical restaurant that uses local ingredients and recipes, and then head to Frutillar to see the city and its attractions. We continue following the lake route, passing through Punta Larga and Totoral to the city of Llanquihue, where the Maullín River begins. Finally, we visit the city of Puerto Varas, the tourism capital of southern Chile.



CULTURAL FULL DAY

TECHNICAL DETAILS

Duration: 8-10 hrs

Distance by car: 160 km **Distance on foot:** 6 km

Physical difficulty: Walk with low difficulty **Option 1:** by bicycle medium difficulty

EQUIPMENT INCLUDED

Hiking poles, raincoat, sunscreen, box lunch or lunch, snack, and drinks.

Option 1: Bicycle + helmets + gloves

RECOMMENDED ATTIRE

LAHUEN ÑADI & CHAULLÍN

CHAULLÍN ISLAND

The day begins with a visit to the Lahuén Ñadi Natural Monument that consists of 200 hectares of pristine alerce (Patagonian cypress) forest just 15 kilometers from the city of Puerto Montt. We begin the tour with a trail apt for people with disabilities and enter the forest to see a 1,600-year-old tree. We continue on to Calbuco, where we sail for 15 minutes to Chaullín Island for lunch before exploring the island, which is a living display of the zone's history, its customs, and a century-old arrayan (Chilean myrtle) forest.



CULTURAL FULL DAY

TECHNICAL DETAILS

Duration: 7-9 hrs Distance by car: 207 km Distance on foot: 2 km Physical difficulty: Low

EQUIPMENT INCLUDED

Raincoat, sunscreen, box lunch or typical lunch, snack, and drinks.

RECOMMENDED ATTIRE

ROMAHUE TRAIL

ANTONIO FELMER MUSEUM

The day begins with a view of the Senda Nativa Romahué animal rescue and flora and fauna center, where we will see animals endemic to the area, such as pudus (small deer), parrots, and pumas, and we will walk through a humid temperate forest that conserves the zone's characteristic species. Next we will visit the animal rescue center to learn about the heritage of the local fauna and the impact of humans on their habitat. After lunch, we visit the Antonio Felmer Museum, where the owner's story brings to life the experience of the colonization period in this zone.



CULTURAL FULL DAY

TECHNICAL DETAILS

Duration: 7-9 hrs **Distance by car:** 97 km **Distance on foot:** 6 km

Physical difficulty: Walk with low difficulty

Optional: fly fishing.

EQUIPMENT INCLUDED

Water boots, raincoat, sunscreen, snack and drinks

Optional: Rod + lures/flies + line and reel

RECOMMENDED ATTIRE

MARKET & FARM TO TABLE

CALBUCO / ANGELMÓ MARKETS

The experience begins early in the morning. There is a one hour drive to the market, which may be Angelmó or Calbuco.


At the market, our guests get to choose the freshest products from the sea and earth.

Then, back at the hotel, there is a visit to our garden.

There we do a short introduction to permaculture, bio-intensive gardens, and our production system.

Then, there is harvesting experience, were our guests get to collect fresh products.

Afterward, there is a cooking lesson with the products picked at the garden at AWA's private Villa.



CULINARY FULL DAY

TECHNICAL DETAILS

Duration: 6-7 hrs
Distance by car: 150 km
Distance on foot: 1,5 km

Physical difficulty: Walk with low difficulty

EQUIPMENT INCLUDED

All the implements for the harvesting and cooking.

RECOMMENDED ATTIRE

Comfortable shoes.

FARM TO TABLE

AWA'S ORGANIC GARDEN

The experience begins at mid-morning, with a short walk to AWA's organic garden, located just 500 meters away from the hotel. The path goes by the photovoltaic plant, one of the largest in Patagonia.

At the garden, we do a short introduction to permaculture, bio-intensive gardens, and our production system.

Then, there is harvesting experience, were our guests get to collect fresh products.

Afterward, there is a cooking lesson with the products picked at the garden at AWA's private Villa.



CULINARY HALF DAY

TECHNICAL DETAILS

Duration: 3-4 hrs

Distance on foot: 1 km

Physical difficulty: Walk with low difficulty

Cooking lesson at AWA's Villa or at AWA's Restaurant.

EQUIPMENT INCLUDED

All the implements for the harvesting and cooking.

RECOMMENDED ATTIRE

Comfortable shoes.

SCENIC FLIGHT - HELICOPTER

RELONCAVÍ ESTUARY, COCHAMÓ VALLEY


The excursion starts at AWA and heads east towards Osorno Volcano. The ride snails through hidden valleys within the Andes with views to pristine turquoise lakes and ancient forests.

The goal is Cochamó, Chilean Mecca for rock climbing and also known for its similarity to Yosemite, but not as accessible, nor as crowded.

After lunch, the ride flights back to AWA passing over Calbuco Volcano, overlooking the traces from 2015 eruption and the crater from the active mountain.

The excursion ends at AWA.

Price: 1.500 USD



RATES

1 Pax: 1,500 USD2 Pax: 750 USD3 Pax: 500 USD

FLIGHTS HELICOPTER

TECHNICAL DETAILS

Duration: 1 hrs **Flight duration:** 1 hrs **Km in flight:** 200 km

Helicopter Model: Robinson R66

Capacity: 4 pax + guide

EQUIPMENT INCLUDED

Premium box lunch + Almaviva wine

RECOMMENDED ATTIRE

EXCURSION FLIGHT - HELICOPTER

RELONCAVÍ ESTUARY AND PUELO RIVER VALLEY

The excursion starts at AWA and heads east towards Osorno Volcano. The ride snails through hidden valleys within the Andes with views to pristine turquoise lakes and ancient forests.


The goal is Cochamó, Chilean Mecca for rock climbing and also known for its similarity to Yosemite, but not as accessible, nor as crowded.

The helicopter lands at a spectacular viewpoint within the granite mountains, where the passengers go for a short hike while our guides prepare lunch.

After lunch, the ride flights back to AWA passing over Calbuco Volcano, overlooking the traces from 2015 eruption and the crater from the active mountain.

The excursion ends at AWA.

Price: 2.600 USD



RATES

1 Pax: 2,600 USD2 Pax: 1,300 USD3 Pax: 865 USD

FLIGHTS HELICOPTER HALF DAY

TECHNICAL DETAILS

Duration: 5-6 hrs **Flight duration:** 1,5 hrs **Km in flight:** 200 km

Helicopter Model: Eurocopter AS350 B3

Capacity: 4 pax + guide

Physical difficulty: Walk with medium difficulty.

EQUIPMENT INCLUDED

Hiking poles, sunscreen, box lunch or lunch, snack, and drinks.

Premium box lunch + Almaviva wine

RECOMMENDED ATTIRE

SCENIC FLIGHT - SEAPLANE

RELONCAVÍ ESTUARY AND PUELO RIVER VALLEY

The flight begins at our dock in AWA, taking of from the Llanquihue Lake towards the Osorno Volcano.

We enter through the estuary, passing by the sea lion colonies, alerce (Patagonian cypress: Fitzroya cupressoides) forests, and surrounded by the mountains that line the estuary. When the estuary ends, we continue along Ralún and the banks of the Petrohué River until we come to Lake Llanquihue and then continue along its southern bank toward the city of Puerto Varas. After flying over the city, we continue following the course of the Maullín River, and then end the flight at our dock in AWA.

Price: 1.650 USD



RATES

1 Pax: 1,650 USD2 Pax: 825 USD3 Pax: 550 USD

FLIGHTS SEAPLANE

TECHNICAL DETAILS

Duration: 1 hrs **Km in flight:** 150 km

Airplane Model: Cessna 206 Seaplane

Capacity: 2 pax + guide

RECOMMENDED ATTIRE


EXCURSION FLIGHT-SEAPLANE

RELONCAVÍ ESTUARY AND PUELO RIVER VALLEY

The flight begins at our dock in AWA, taking of from the Llanquihue Lake towards the Osorno Volcano, with views of the Punteagudo and Calbuco volcanoes, heading south towards Leptepu Fjord where Pumalin Park begins, Cahuelmo, Quintupeu and Vodudahue are the following fjords to be crossed, flying over Iconic ranches as Pillan and Reñihue where the headquarters of the Pumalin Proyect used to be, now both farms driving environmental projects by private foundations.

The destination is Lago Negro in Parque Puamliun, where water landing is the only access, here on a small beach at the out take of the Lake, a Chease and wine will be served with what probably is the most acknowledged wine of Chile, AlmaViva, meaning living soul, a salute will be done to honor Douglas Tomkins as gratitud for his magnificent.

Price: 3.700 USD



RATES

1 Pax: 3,700 USD 2 Pax: 1,850 USD 3 Pax: 1,230 USD

FLIGHTS SEAPLANE HALF DAY

TECHNICAL DETAILS

Duration: 7-8 hrs **Flight Duration:** 3-4 hrs **Km in flight:** 660 km

Airplane Model: Cessna 206 Seaplane

Capacity: 2 pax + guide

Physical difficulty: Walk with medium difficulty.

EQUIPMENT INCLUDED

Hiking poles, sunscreen, box lunch or lunch, snack, and drinks.

Premium box lunch + Almaviva wine

RECOMMENDED ATTIRE